License Compliance & Lands Services Q1 Business Review & Q2 Forecast

Grant PUD Commission Meeting – April 9, 2024



Departmental Purpose and Goal

 In alignment with Grant PUD's safety, financial, and compliance goals, the License Compliance & Lands Services Department is responsible for the protection of Grant PUD's natural resources through implementation of the Priest Rapids Project license, management of Grant PUD's lands and waters within the Project Boundary, and in providing company-wide real property, permitting, and geographic information system (GIS) services.



License Compliance & Lands Services 2024 Goals

- Conduct all work in a manner that sends everyone home safely at the end of the day
- Identify and resolve reservoir safety issues
- Support District projects with high-quality real estate, permitting, and GIS services
- Develop a service request procedure for real estate services
- Continue enhancement of the Regulatory Scoping Tool to streamline the NCRRP and permitting processes
- Complete 2023 Recreation Usage Report and update Crescent Bar Golf Course Analysis
- Complete risk/compliance review of flowage easements on private property
- Ensure exit of orchard operations results in minimal impact to resources

2023 Compliance Review



• Safety

- Recordable incidents = 0
- Injuries = 0
- Non-recordable incidents = 0
- Vehicle incidents = 0
- Safety meeting attendance = 94%
- Job Site Reviews = 0
- Regulatory Review (LCLS only)
 - FERC filings by Grant PUD = 1
 - Filings by third-parties = 0
 - FERC approvals/orders/notices = 0

License Implementation

License Implementation – Q1 Review

- Preparing to remove potentially hazardous manmade reservoir features (buoys, etc.)
- Completed 2023 recreation monitoring report
- Completed Wanapum Visitor Center repairs
- Hired temporary and seasonal LRM positions
- Exploring cost-efficiencies for sign manufacturing and road/gravel work
- Weed spraying and vegetation management



License Implementation – Q2 Forecast



- Adding Year 6 data to Crescent Bar Golf Course Analysis
- Analyzing flowage easements throughout Project area
- Preparing schedule and strategy for 2027 Recreation Resources Management Plan update
- Working with Security and External Affairs on 2024 recreation season prep
- Refining project prioritization assessment

License Implementation – Q2 Forecast

- Complete rec site access/gravel parking lot maintenance
- Vantage Recreation Area
 - ✓ Install irrigation system in day-use area through agreement with KittCo for water
 - ✓ Replace boardwalk; install trail signs, fencing, irrigation system; upgrade railing

• Reservoir safety assessment

- AUS divers conducted underwater surveys, will prepare for removal of potentially hazardous features
- Maximo work orders
 - ✓ Refining preventative maintenance tasks to capture all work

License Implementation – Q2 Forecast

• Prepare for 2024 recreation season

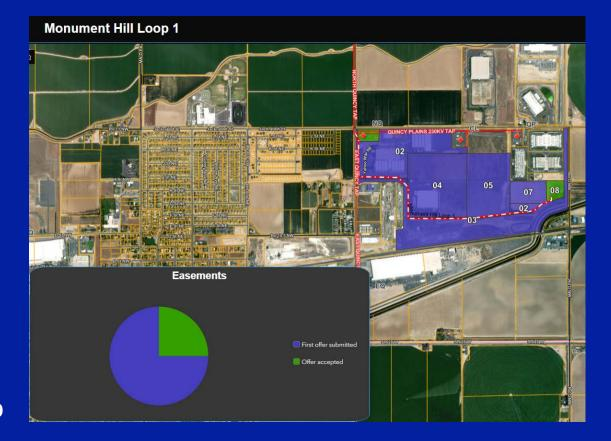
- ✓ Complete hiring seasonal aides for rec site maintenance
- ✓ Complete site inventories
- Annual regulatory agency meeting March 26
 - ✓ WDFW, BOR, and Grant County officials attended
 - ✓ Coordinate shoreline and recreation activities
- Annual rec season enforcement meeting May 15
 - ✓ Coordinate enforcement efforts with GCSO, KCSO, WDFW, Live Nation, local communities
- Annual CB HOA community meetings April 20, May 4, June 1

Lands and Permitting Services

Lands & Permitting Services – Q1 Review

• QTEP

- Monument Hill Loop 1
 - All 8 ROEs and easements obtained
- Monument Hill to Rocky Ford
 - All ROEs obtained
 - ✓ 6 of 11 easements obtained (all offered)
- Mountain View Loop 1
 - ✓ 3 of 3 easements obtained
- Columbia to Mountain View
 - ✓ All but 1 ROE obtained
 - ✓ 3 of 16 easements obtained (all offered)
- Wan-MV segment
 - Environmental studies being wrapped up
 - ✓ USBR engagement for license agreement
 - ✓ 8 ROEs obtained



Lands & Permitting Services – Q1 Review

• Larson/Stratford 115kV relocation

- All Rights-of-Entry secured (for Road 20 NE to Stratford Substation)
- ✓ 2 of 6 easements obtained (all offered)
- Fiber Expansion
 - Wrapping up permitting support for final phase of project
- **Power Delivery Facilities**
 - Ephrata Service Center property acquisition in negotiations



Lands & Permitting Services – Q1 Review

- PR Siphon Intake and PR Spillway project support
 - ✓ Permit application development underway
- Environmental Affairs project support
 - ✓ Sand Hollow road maintenance and signposts
 - ✓ PRRA shoreline work
 - ✓ Crescent Bar Riverbend Park irrigation extension
 - ✓ Crescent Bar lease area projects
 - ✓ Auvil, Cheri Barn orchard removals
- WSDOT franchise consolidation
 - ✓ Preparing for I-90 and SR-28 submittal to WSDOT



Lands & Permitting Services – Q2 Forecast

- Lands & Permitting Supervisor backfill
- QTEP
 - Easement acquisitions for Monument Hill-Rocky Ford, Columbia-Mountain View;
 Wanapum-Mountain View Rights of Entry
- WSDOT franchise consolidation
 - ✓ Complete I-90 and SR-28 submittal to WSDOT
- Larson-Stratford
 - ✓ Complete obtainment of needed easements
 - ✓ Prepare for second phase of project from Road 16 NE to Road 20 NE
- Other
 - ✓ Large Power Solutions Rainier Project distribution pole replacement/3-phase feed
 - ✓ Priest Rapids Siphon Intake and Spillway Stabilization permit submittals
 - ✓ Distribution work orders

Thank you!

What did you like most about your visit to this recreation site? *

crowded.

clean.

visit

proximity

crowded

Accessible

river.

Wonderful

calmness

Free.

nature

Small covered safe. people years. stopped neaceful Life trails Remoteness night neacefulness access. Confident maintained ramp place cest Vast gorge to. by. Family here. launch mest Love day Easy home Beauty Awesome view. iťs kids area wind safe free spot big sites. super lot Security view felt good quiet. site close scenery great PUB long walking ocation **IP** bathrooms Rock host iness

O

Word cloud

Beach Lots job dock auiei tables Campsite open Wide Time forest park grounds. camp swimming closeness Convince weather Ease 1111 parking sandy Reating days Desert TREES concer relaxing put upgrade Private Campground ła Fishing busy organized Columbia Beach. water. kind Rocks **Spacious** recreation Improvement campsite. Calm protected site. star feet. renue

Grant PUD

Our Mission

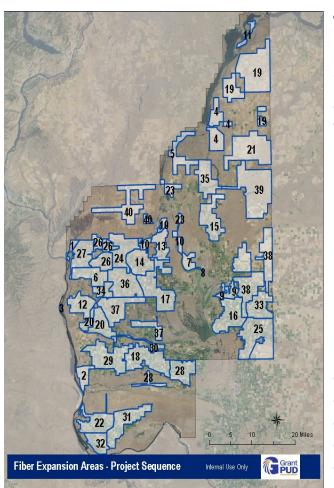
To safely, efficiently and reliably provide electric power and fiber optic broadband services to our customers.

North Sky Communications Fiber Update Safety Quality Efficiency

Grant PUD

Powering our way of life.

Fiber Expansion Areas



1 Crescent Bar: Off Island + Trinidad 2 Beverly and Schawana **3 Sunland Estates 4 Coulee City Area** 5 Blue Lake/Park Lake/Alkali Lake 6 Ancient Lake/White Trail 7 McConihe/Neppel/Stonecrest 8 ML: Complete Base Area 9 Kittleson/Rd N Industrial/Wheeler **10 Ephrata City Limits/Rocky Ford/N. of Naylordale 11 Electric City: Steamboat Rock to Osborn Bay** 12 Cave B to Beverly Burke/2 SW to 2 NW **13 Ephrata: South Ephrata Substation** 14 Rd. 9 NW and Hwy. 283 **15 Glovd to Stratford 16 Perch Point/Wilbur Ellis to I-90** 17 Dodson to Winchester Wasteway N I-90 **18 Royal City Surrounding Area** 19 Complete Hartline Area/Rd V NE at Rd 47 NE **20 George Area Completion** 21 Between Hartline and Wilson Creek 22 Mattawa Surrounding Area 23 Soap Lake: SE Fish Hatchery & N to Lake Lenore **24 Winchester 25 Warden Area Completion** 26 North, East and South of Quincy 27 NW and SW of Quincy

28 Rd A SE/Smyrna/Crab Creek





29 Jericho
30 Dodson to Frenchman
31 Wahluke Area East of Mattawa
32 Desert Aire to Rd O SW
33 I-90 Rd U NE/SE
34 Hwy 281 N. of I-90 to Rd. 3
35 Stratford/Summer Falls/Billy Clapp
36 Adams Road NW to Winchester Wasteway N. of I90 to Rd. 7
37 Braden to George and Black Sands
38 Ruff
39 Wilson Creek Area

40 Sagebrush Flats/Johnson Rd. NW

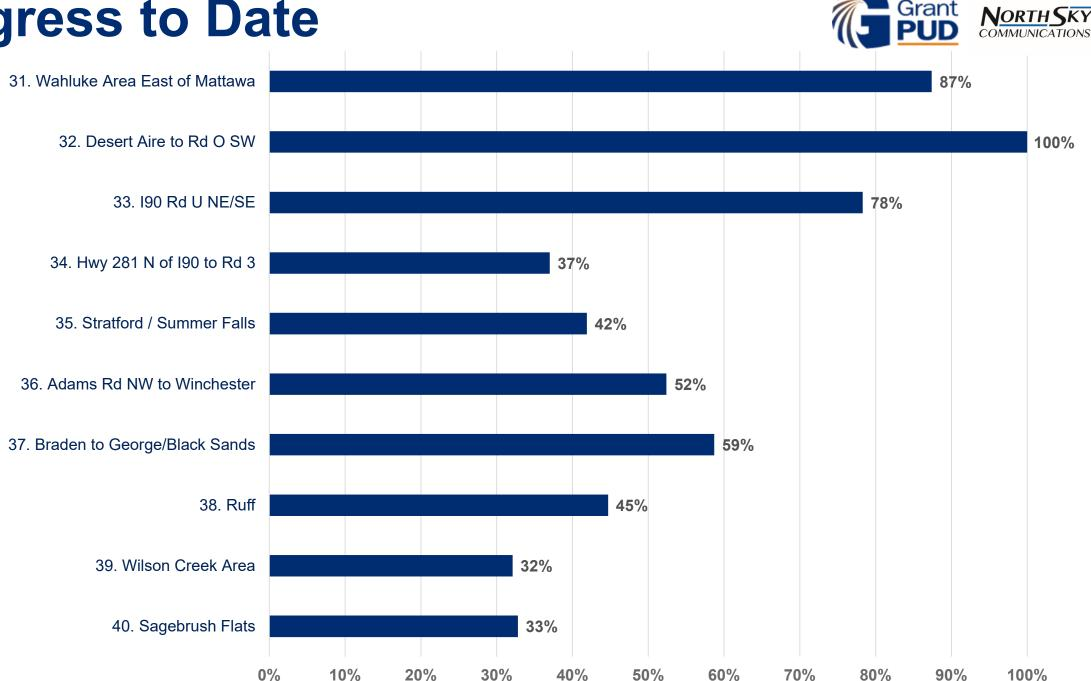
Project Schedule Construction





			Projected Release
•	Area 31	Wahluke East of Mattawa	04/05/24
•	Area 32	Desert Aire to Rd O SW	04/19/24
•	Area 33	I-90 Rd U NE/SE	05/10/24
•	Area 34	Hwy 281 N or I-90	05/22/24
•	Area 35	Stratford/Summer Falls	06/10/24
•	Area 36	Adams Rd NW to Winchester	07/01/24
•	Area 37	Braden to George/ Black Sands	07/15/24
•	Area 38	Ruff	08/29/24
•	Area 39	Wilson Creek Area	10/03/24
•	Area 40	Sagebrush Flats/ Johnson Rd	10/31/24

Progress to Date



Project Miles

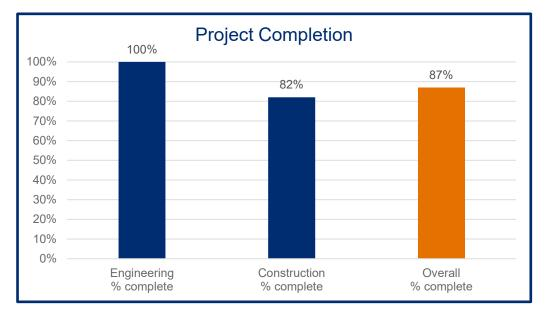




Areas 1-40	PUD Original Miles	NSC Actual Miles	Percent
Underground	176	334	190%
Aerial	1408	1316	93%
Total	1584	1650	104%

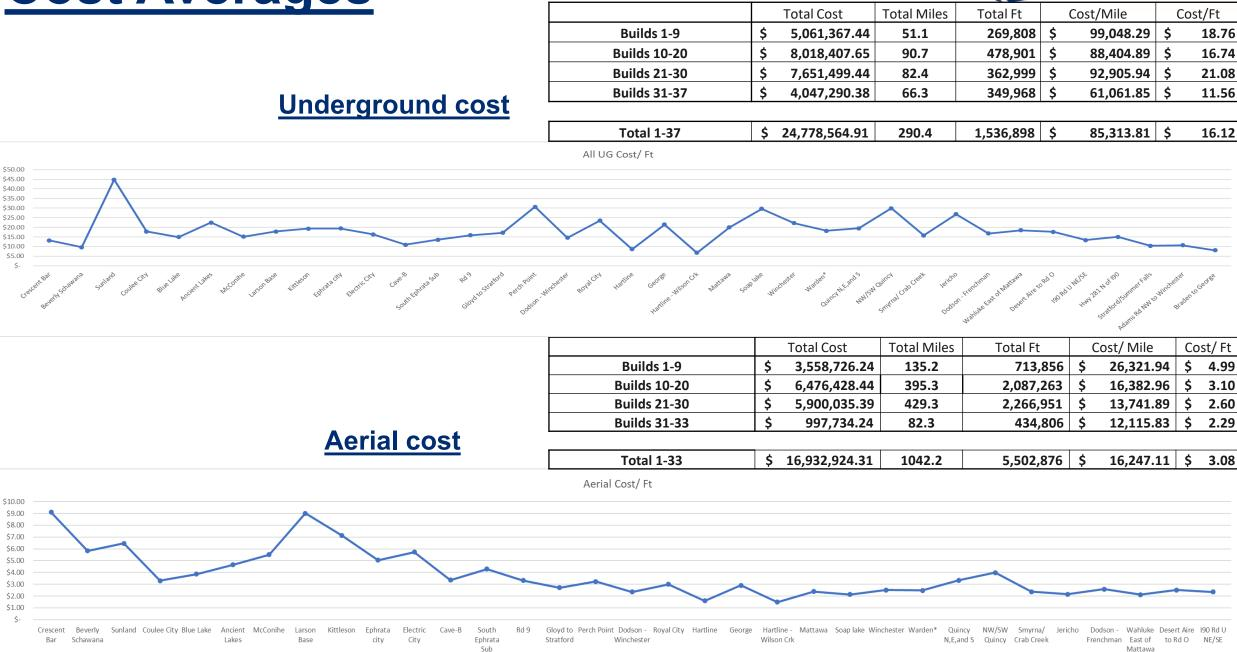


Miles Completed	2019	2020	2021	2022	2023	2024 Q1	2024 Remaining
Underground	29	57	67	54	96	15	16
Aerial	68	128	270	267	211	96	276
Total	97	185	337	321	307	111	291



Cost Averages



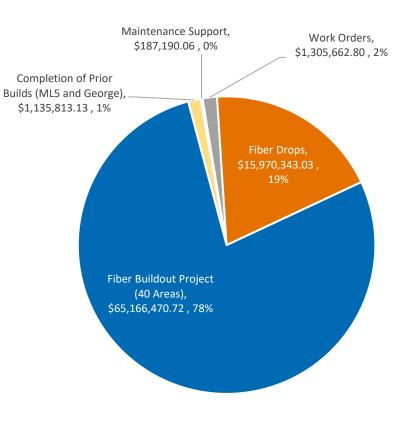


Financial– North Sky Contract



\$83,765,479.74

ltem	2019 Invoices with tax	2020 Invoices with tax	2021 Invoices with tax	2022 Invoices with tax	2023 Invoices with tax
Completion of Prior Builds (ML5 and George)	\$1,135,813.13	\$0.00	\$0.00	\$0.00	\$0.00
Maintenance Support	\$84,982.40	\$0.00	\$57,422.34	\$40,573.57	\$4211.75
Work Orders	\$0.00	\$183,196.42	\$466,835.99	\$436,391.47	\$219,238.92
Fiber Drops	\$1,859,915.25	\$2,988,208.43	\$4,170,025.14	\$3,285,766.66	\$3,666,427.55
Fiber Buildout Project (40 Areas)	\$7,534,766.92	\$15,031,691.13	\$14,600,483.32	\$14,182,404.29	\$13,817,125.06
Annual Total	\$10,615,477.70	\$18,203,095.98	\$19,294,766.79	\$17,945,135.99	\$17,707,003.28



Completion of Prior Builds (ML5 and George)

- Maintenance Support
- Work Orders
- Fiber Drops
- Fiber Buildout Project (40 Areas)

Questions Comments

Thank you for your time and support on this project.



Powering our way of life.



Telecom & Fiber Services

Quarter 1 2024 Business Report

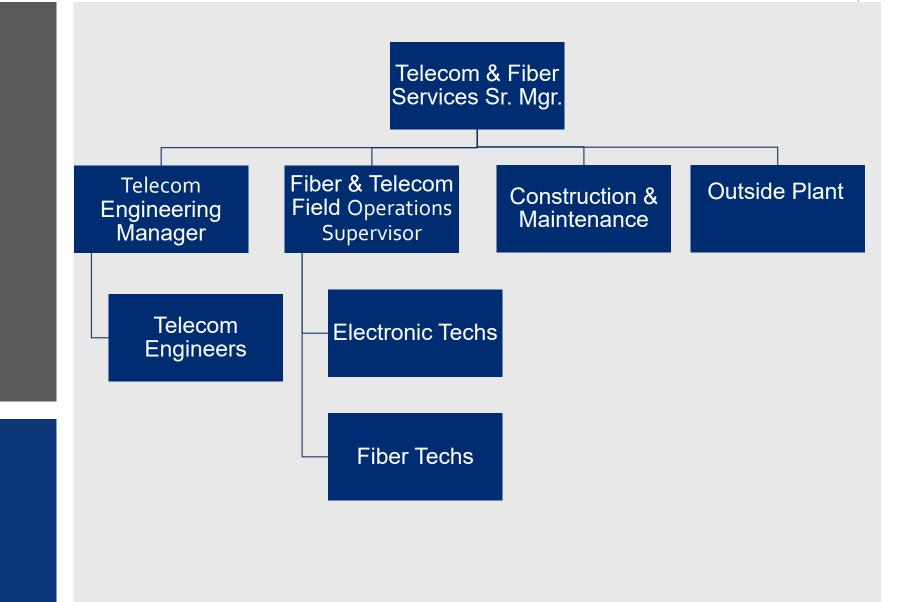
April 9, 2024



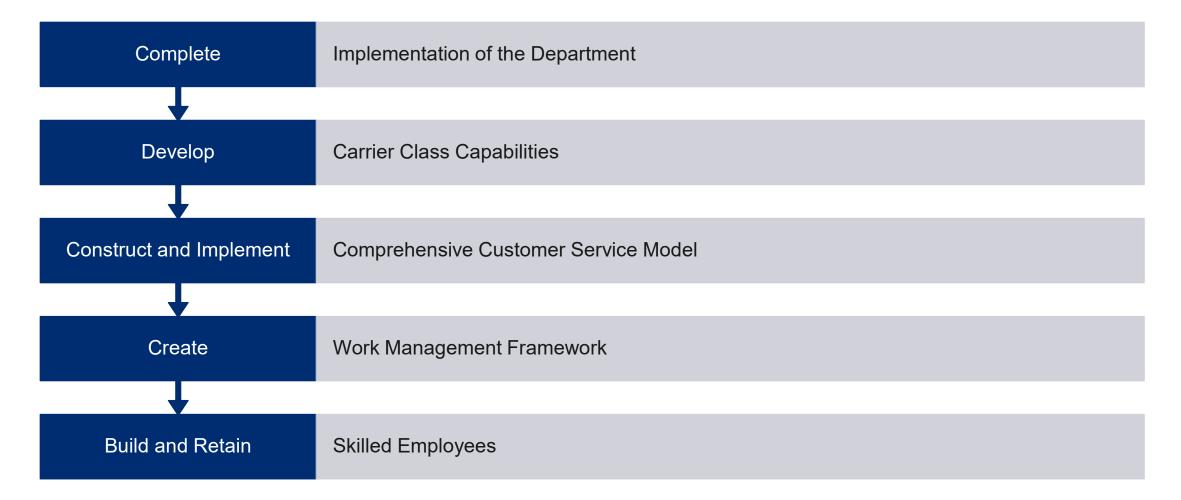
Powering our way of life.

Grant High Speed Network

Telecom & Fiber Services



Strategic Pillars



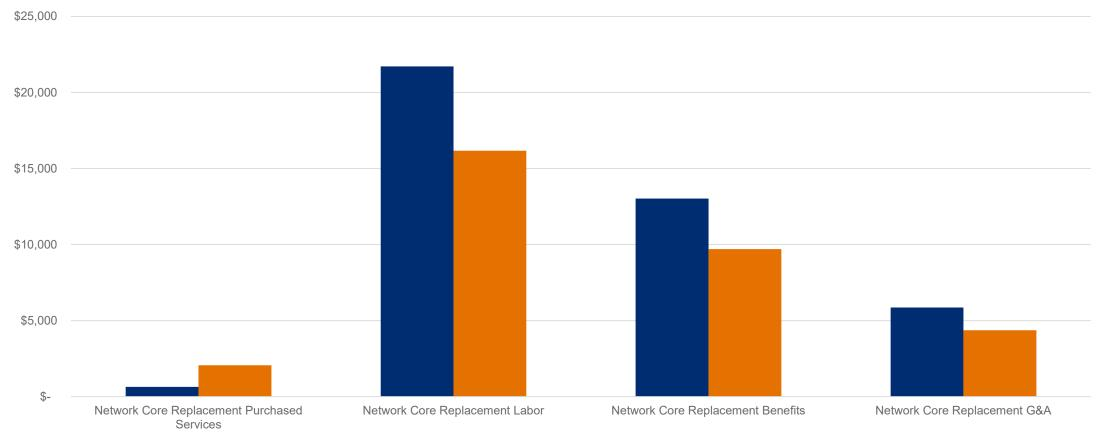


Telecom Engineering and Electronic Technician Workload

Information Technology (IT) systems	Operational Technology (OT) systems	Fiber Technology (FT)		
Israel Lima Joel Curry Isaac Martinez	Kendall Zaugg	Troy Holt Eugene Anderson Kevin McKee Mara Hornsby		
Foreman – Steve Argo	Foreman – Ted Harris	Foreman – Bill Harrison		
David Jones, Paul Cline, Bart Knoll,	Silver Flores, Joe Farmer, Dave Boggs, Igor Babak, Brandon White	Rene Vela, Rob Haley, JD Bowkett		
 Business Routers, Switches, and Networks Business Wireless and Business Wired Networks Phone Systems Telephony, Cisco UCCX, headsets, voicemail systems, cell phone booster etc Avtech Dispatch Console Data Center Coordinator(manages the labor effort associated in said location) Mobile Radio Systems Business Firewalls Security Systems, Genetec A/V and PA systems DC plants for IT 	 SCADA RTUs/Telemetry OT Transport/ICON and Transfer Trip Comms OT Firewalls EMS GMS Power Production Coordinator DC plants for OT Microwave Systems Water Quality and Air Quality monitoring 	 The FTTH System ONTs/Gateways Hut/Hub Electronics DC Plants Distribution Backbone Electric System fiber AMI media convertors, Transport/Nokia Wholesale Wireless 		



Nokia Project





Construction and Maintenance

Date	Project	Departments
January	HUB 107 Expansion Ephrata Airport MV1 Expansion Refuge ML1 Expansion Lakeside Drive	Telecom Engineering, Fiber Techs, and Electronic Techs
February	ML3 Expansion Knolls Vista HUB 062 Expansion HUB 009 Expansion SL1 Expansion ML5 Expansion Maple Landing Phase 1 CB1 Expansion Crescent Ridge Phase 3	Telecom Engineering, Fiber Techs, and Electronic Techs
March	Ziply (Quincy to Soap Lake) ML2 Feed Outage Rd 5 Cable 5 Quincy Outage HUB 063 Outage	Telecom Engineering, Fiber Techs, and Electronic Techs

Grant High Speed

Strategic Plan – Objective 7



Develop A Sustainable Fiber Optic Network

We are committed to expanding and maintaining our wholesale fiber optic network to all the people of Grant County. We seek to identify and offer services that meet customers' needs and increase network revenue for the utility. As with all utility services, we make decisions that best serve present and future generations of customers.

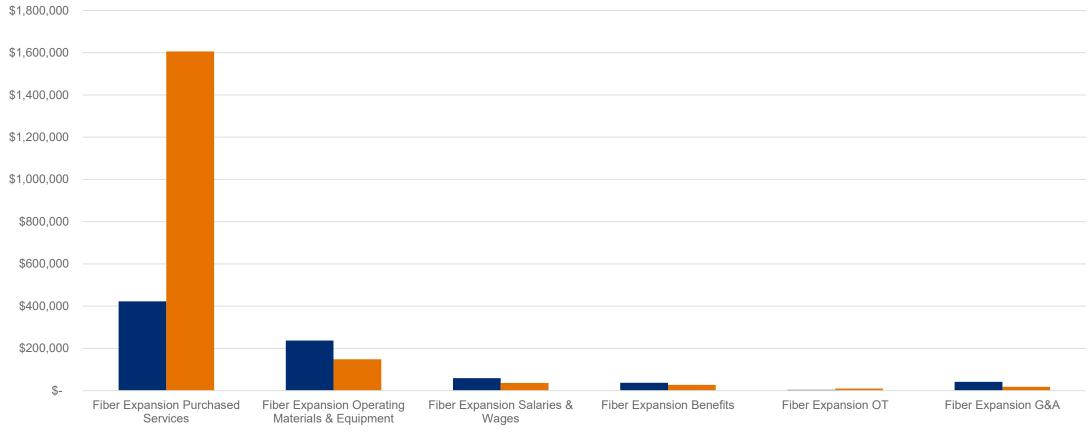
Fiber Expansion

Schedule

Area	Location	Make Ready Remaining	Release Date
25	Warden Area	Complete	June 13th – 100% Complete
26	North, East and South of Quincy	Complete	June 15th – 100% Complete
27	NW/SW Quincy	Complete	9/15/2023 – 100% Complete
28	Rd A SE/Smyrna	Complete	11/22/2023 – 100% Complete
29	Jericho	Complete	2/26/2024 – 100% Complete
30	Dodson to Frenchman	Complete	3/11/2024 – 100% Complete
31	Wahluke Area East to Mattawa	9	4/5/2024
32	Desert Aire to Rd O	Complete	4/19/2024 – 100% Complete
33	I-90 Rd U NE/SE	4	5/10/2024
34	Hwy 281 N. of I-90 to Rd. 3	6	5/22/2024
35	Stratford/Summer Falls/Billy Clapp	6	6/10/2024
36	Adams Road NW to Winchester Wasteway N. of I90 to Rd. 7	38	7/1/2024
37	Braden to George and Black Sands	25	7/15/2024
38	Ruff	68	8/29/2024
39	Wilson Creek Area	45	10/3/2024
40	Sagebrush Flats/Johnson Rd. NW	40	10/31/2024



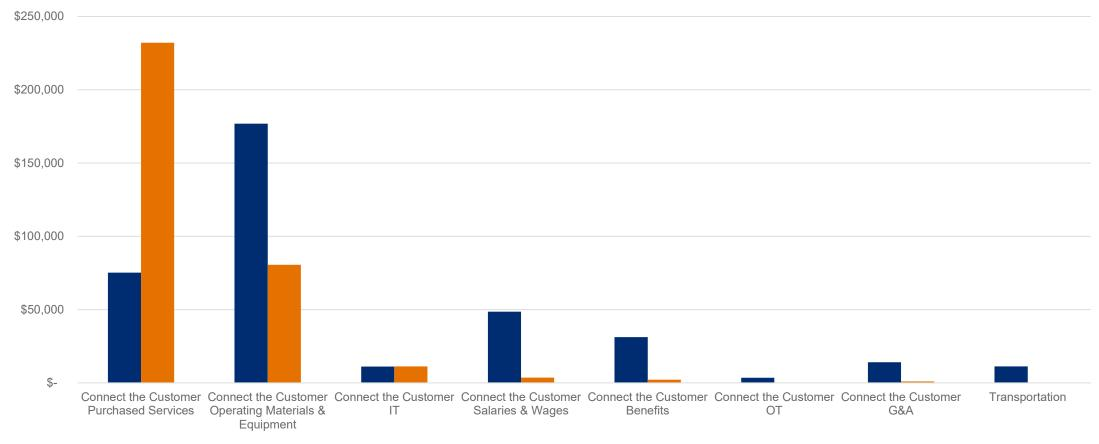
2024 Fiber Expansion



■January ■February



2024 Connect the Customer



January February

Grant High Speed Network

Active Wholesale Fiber Participation

As of February 2024

Area	Potential Subscribers	Actual Subscribers	Participation Actual
Coulee City	985	529	53.71%
Desert Air	1142	1091	95.53%
Electric City	767	507	66.10%
Ephrata	5309	3942	74.25%
Grand Coulee	663	416	62.75%
Hartline	181	119	65.75%
Mardon	683	461	67.50%
Mattawa	1859	1548	83.27%
Moses Lake	18291	13533	73.99%
Quincy	4036	3195	79.16%
Royal City	1685	1045	62.02%
Soap Lake	2541	1650	64.94%
Warden	1523	866	56.86%
Wilson Creek	163	98	60.12%
George-Burke	1052	897	85.27%
	40,880	29,897	73.13%



2023 Capital, O&M and Billed Revenue

	2024 Wholesale Fiber						
\$3,000,000							
\$2,500,000							
\$2,000,000							
\$1,500,000				-			
\$1,000,000							
\$500,000							
\$-		January		February			
	Capital Fiber Expansion O&M Salaries & Wages	Capital Connect the Customer O&M Materials & Equipment	Capital Cable Replacement	Capital Electronic ⁻ Wholesale Fiber R			

Questions



Powering our way of life.